64, 66, 68 And 68A Old Shoreham Road BH2022/01629



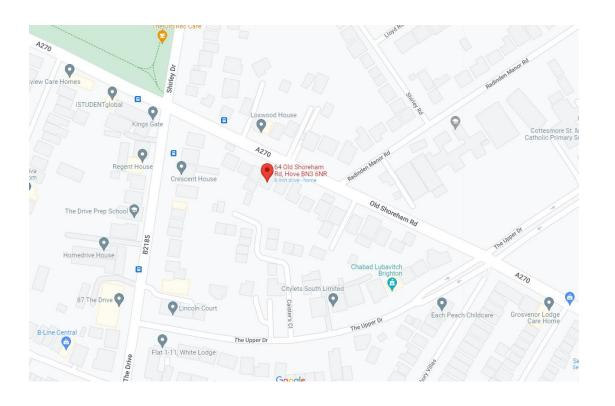


Application Description

 Remodelling of 4no. detached dwellinghouses including raising roof heights to create additional storeys, alterations and extensions.



Map of application site



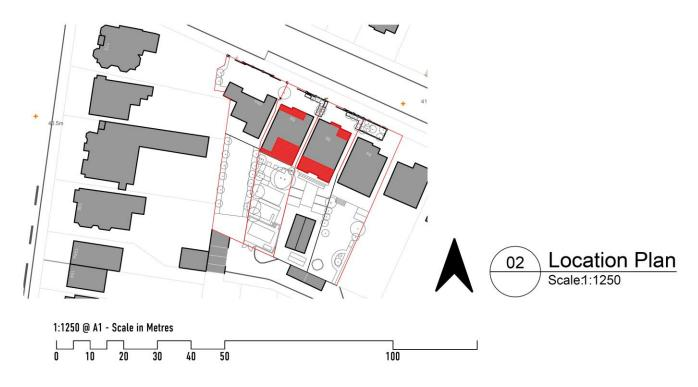


Existing Location Plan



City Council

Proposed Location Plan





Aerial photo(s) of site





3D Aerial photo of site





Street photo of site – facing east



City Council

Street photo of site: facing west



Street photo of site: facing west

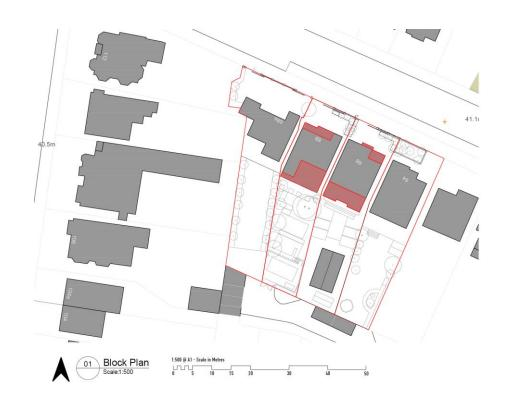


Existing Block Plan





Proposed Block Plan





070

Existing Elevations no.64



Existing Elevations no.66





Existing Elevations no.68





Existing Front Elevation no.68A





Existing Rear Elevation no.68A

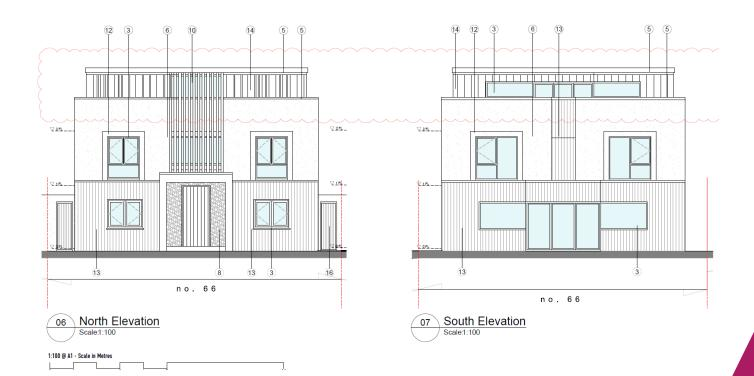




Proposed Elevations no.64



Proposed Elevations no.66





Proposed Elevations no.68



Proposed Front Elevation no.68A





Proposed Rear Elevation no.68A





Contextual Front Elevation





Visualisations





Design and Appearance

Impact on Amenity



Conclusion and Planning Balance

- Design, scale and appearance is considered to be appropriate and would successfully integrate into the existing streetscene.
- The scheme would have acceptable impacts on amenity.

Recommendation: Approve

